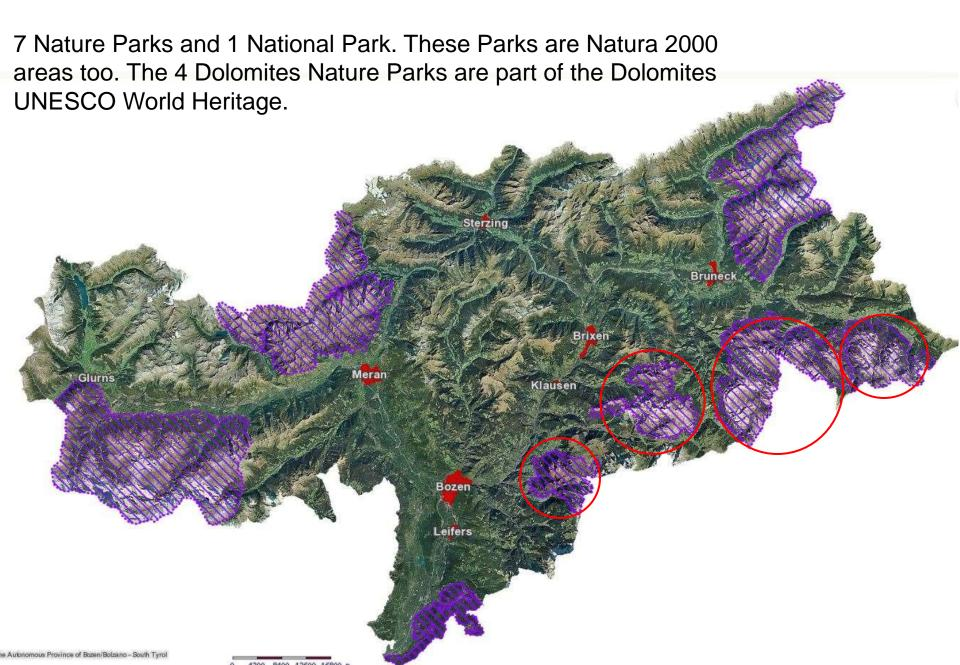


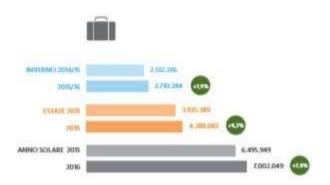
#### South Tyrol:



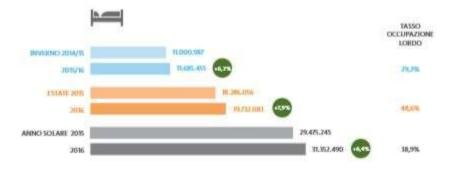




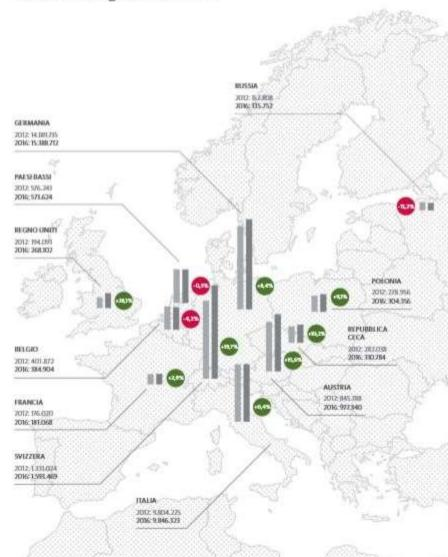
#### Arrivi

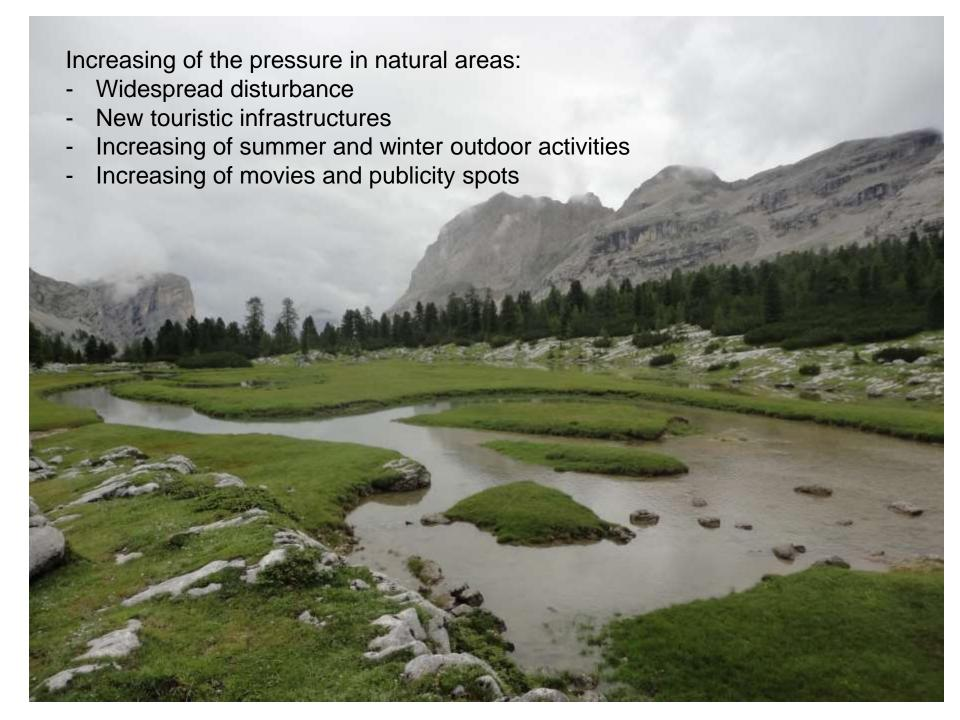


#### Pernottamenti



#### Pernottamenti per mercato Variazioni negli ultimi 5 anni







Increasing disturbance of the wild animal population

#### AUTONOME PROVINZ BOZEN - SÜDTIROL

28. Natur, Landschaft und Raumentwicklung 28.6 Amt für Naturparke



#### PROVINCIA AUTONOMA DI BOLZANO - ALTO ADIGE

**28.** Natura, paesaggio e sviluppo del territorio 28.6 Ufficio parchi naturali

# Freedom with respect Space for People and Wildlife An initiative of Alpenverein Südtirol AVS In cooperation with dministration for Nature Parks) Amt für Naturparke Südtiroler Jagdver Hunting association) Amt für Jagd und Fischerei (Administration for hunting and fishing Club Alpino Italiano CAI

### **Current situation**

Winter-activities in nature are becoming very trendy:

Ski-Touring, Snow-Shoe-hiking, Freeriding, Skiing in free space are fast growing activities and become more from year to year.

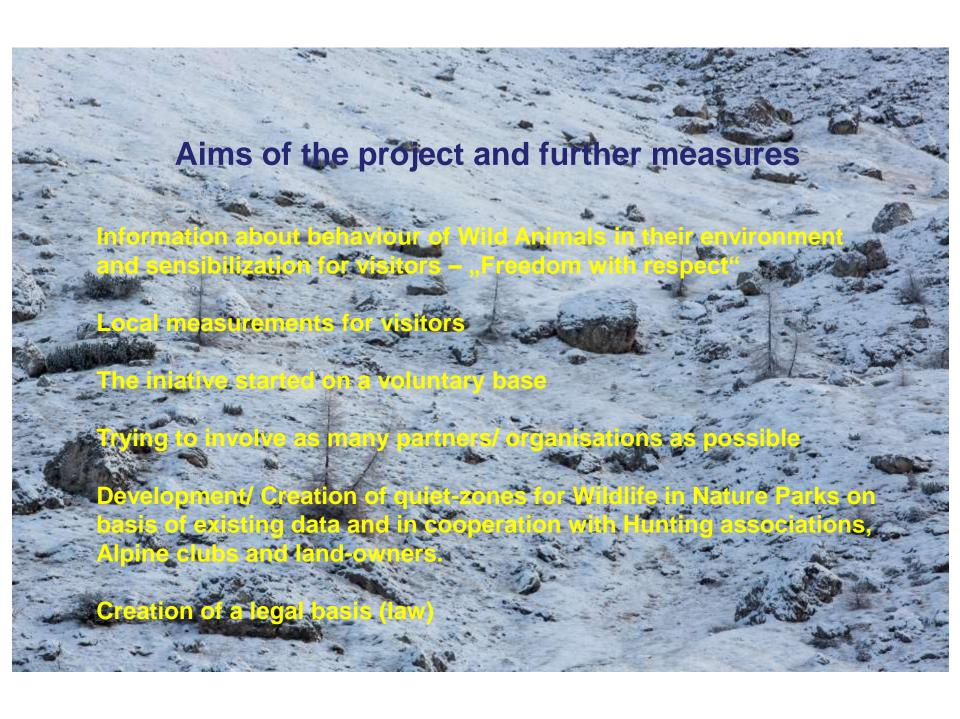
Up to now quiet areas are frequented more and more and suffer from disturbance.

But: Mountains are a living space - also in Winter

Wild animals, such as Ibex, Chamois, Snowhare or Grouse need quiet zones, where they find shelter and food.

Their possibilities to adapt are restricted

The survival of these animals in winter depends last but not least from the existance of **Quiet zones within their habitat** 

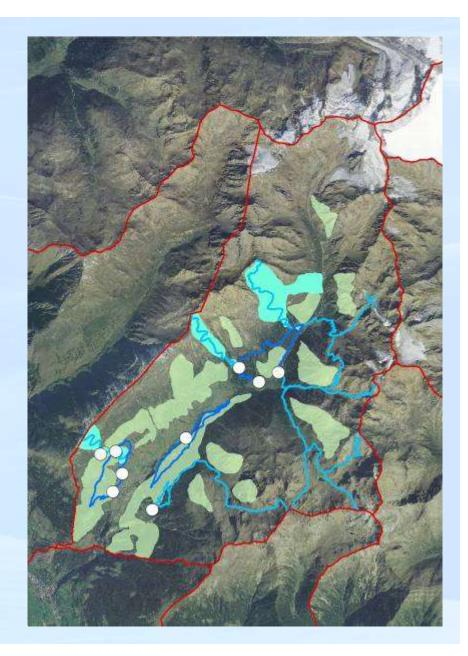


## Measures in pilot areas in South Tyrol Salzburg (A) Latzfons/Feldthurns Matsch/ Schlinig Tirol (A) Tirol (A) Bressanone Bozen Bolzano Dürrenstein Lombardia (II) Naturpark Fanes Trentino (I) Trentino (I) Sennes Prags

### Measures in pilot areas

#### **Example Matsch**

- 1. Mapping of wintering areas
- 2. Mapping Ski-Routes
- 3. Survey of conflict areas
- 4. Proposals for Information-points and regulatory measures



## Measures in pilot areas

concept for information-boards



### Measures in pilot areas

Public relations



#### Feedback of the project:

Positive commentars on social media or discussions group in the internet (example "onthetop").






Collaboration with local hunters to improve Black grouse habitats and to try to guide the ski tourer to reduce the disturbance in the best areas











### Freedom with respect in summer

Example climbing garden "Ciastlins"

The climbing garden is one of several in Nature Park Fanes-Sennes-Prags It is situated close to the breeding area of the local pair of golden eagle

Selection of suitable, already existing climbing gardens in coordination with the Alpine Clubs, landowners and users

These climbing gardens are published in official sport climbing guides and in Internet


Other Climbing gardens are not supported

Access-paths are signposted and marked

Expansions are not requested

If necessary, seasonal restrictions can be applied









### Freedom with respect in summer

Example climbing garden "Ciastlins"



### Freedom with respect in summer



#### Der Steinadler L'aquila reale

#### Information

Körpergröße: 075 - 90 cm, 0 90 - 100 cm





#### Unser Freizeltraum - Lebensraum für Tiere und Pflanzen

Danke für dein Varständ

						Austliegen frühestens Ende juri geRestens Ende August				
Januar Februar Georgeo Febbraio	Marso Marso	April April	Mai	jus Gigns	Sale Sangle	Augat Agratu			November Novembre	
Nosthau sh Mitte Februar Elabbago Withocharts Elefe Februar		Brutcelt ca. 6 o Taga		Heatingshoor			Auxilliogen frühenbers Ende juni spränsbung Ende August			

#### Natur-erbundenes Klettern:

- Vermexie unn ötigen Lärm Plaite die Natur sauber nimm auch Zi-
- Tollettengang halte gerlagend Abstand zu Feisen, Weger und Gewättsern, Klapspier verwenden und 📥 🗂 📥 🖰







### Further steps ...

Constant check of maps

Performance review / Monitoring

Integration of the subject "Leisuretime activities and animals" in different education-programms (Tourguides, Mountain-guides, Nature- and Environment speakers, youth training…)


Sensibilization of all nature users


Signposting of new areas in cooperation with local partners


Improving of the available data about species and their distribution around the year



Problem caused from the high touristic pressure: Example Toblacher Lake





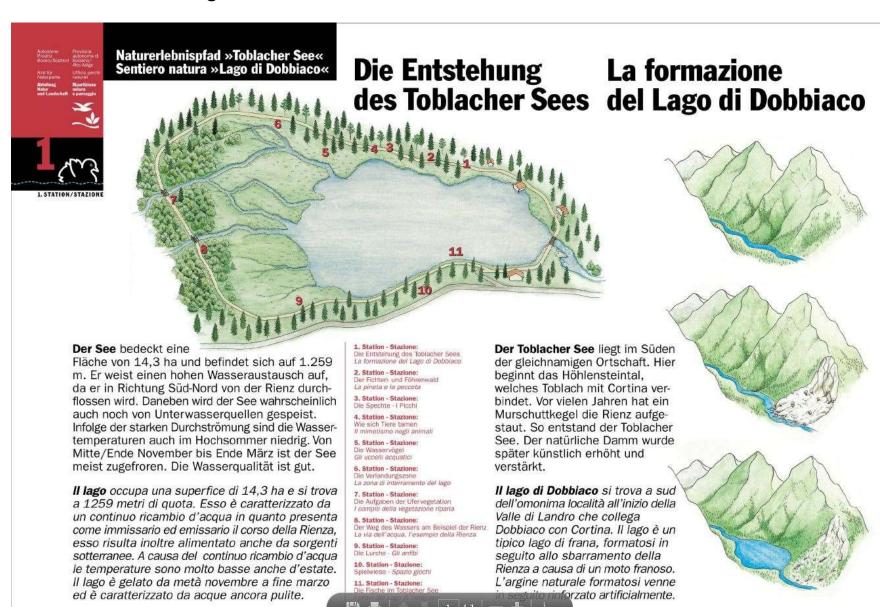


Visitors are used to walk for a long time to go around the lake. In dry period the people went through the meadow, disturbing birds and damaging the wetland vegetation.

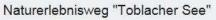


Little Grebe, a species which breeds in the area.


Solution: Planning and achievement of a new and shorter "Experience path" around the lake to guide the visitors.



### The path is attractive and used both summer and winter







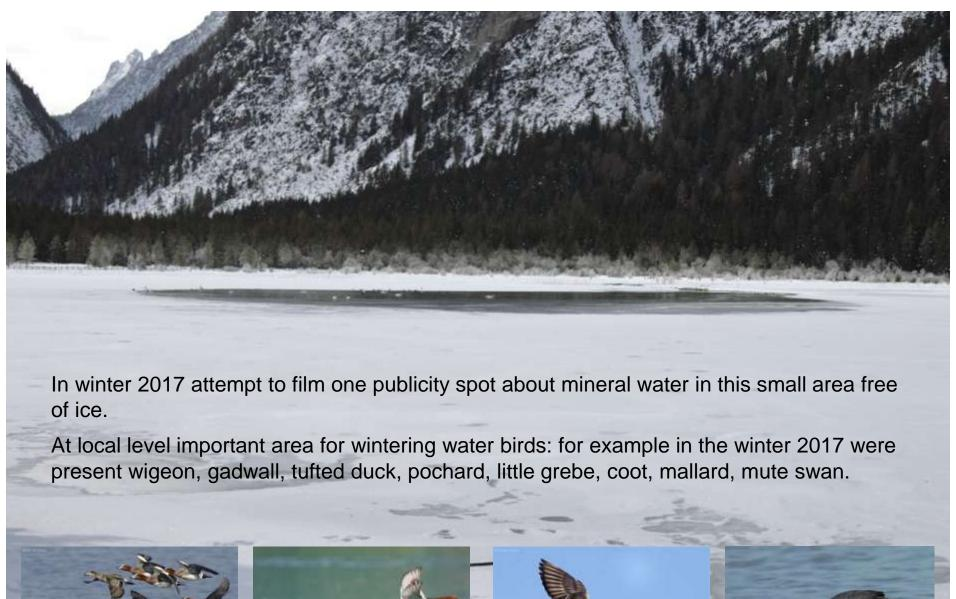






### Toblacher Lake


















# Spot water "Levissima"

### Stevia – Grödental – Via ferrata



Via ferrata realized in spite of negative Natura 2000 evaluation because of possible conflicts with the local golden eagle pair.



High frequentation of the via ferrata from spring to late autumn in an area already with a high touristic pressure and with few undisturbed areas. Possible negative consequences for the golden eagle pair, the peregrine falcon, the chamois population and the rock partridges

After EU recourse demolition of the via ferrata.



The conservation of the alpine biodiversity is only possible, when men are ready to fixe limits and respect them









