

# Alpine activities in favour of ecological connectivity




Admont, 11.12.2104

Dr. Yann KOHLER



### The catalogue of measures



- Overview about different measures in the fileds of agriculture, sylviculture, landscapeplanning, nature protection, infrastructure, education, recreation,...
- Description of the measures and their possible application in future ecological network projects
- Target oriented research tool
- Bibliography, information, contacts, ...
- Since 2012: online database

www.alpine-ecological-network.org



#### 3.3.1. Species-Rich Grassland Programme

contact

3.3.1.	Species-Mon Orassian	a i rogianine
3. Agricuiture; 3.3 Special	programmes for agricultural area	5
the species composition v grassiand to the occurren serves as a simple tool to Identifiable plant species ( pasturage). Farmers retal	will generally remain unchanged a oe of key species of flora. In order r reliable identification of extensive (indicator plants). Participating far in the choice of practices and reso	ion it is managed and its location. If the management method remains unchanged, seel. This correlation opers up the opportunity to link subsidies for extensive to implement this innovative, results-oriented approach, all tof measoder flowers expecies of ring designed in the countence of certain session and operation of the occurrence of certain session merics undertake to preserve the species indirects of their grasslands (measods an uruses to be used, so that biotidientity is not seen as a constraint it calls upon their entitled to bissues count an entative conservation and biotidentity).
	Appropriate habitat approach	Appropriate species approach
Main type of area	Priority areas for biodiversity  Densety populated areas  Areas under high pressure from	☐ Bitver systems ☐ Large forested areas ☐ Perfineters of protected areas agriculture, tourism etc.
Ecological Impact	Reduction of fragmentation	
	☑ Habitat improvement	With appropriate extensive management of meadows, species diversity of fauna as well as flora is increased.
	Element of ecol. connectivity	With a sufficient number of areas and appropriate distribution as part of a biotope networking strategy, these meadows can become core and connecting elements of a biotope network.
	Other	
Impact	Immediate [	Several months 1 - 2 years Long-term (3 years+)
	Comments: The positive Impact or	n fora and fauna continues throughout the vegetation period.
Implementation period	☑ Short (days)	Medium (weeks) Long (months) Very long (years)
	Comments: To achieve the stated reduces workload.	goal (species richness), extensivisation of agriculture is generally required, which also
Scope of Implementation	☑ Very localised (plot) Loc	al (municipality) Regional Transregional National
Scope of impact	☑ Very localised (plot) ☐ Loc	cal (municipality)
	Comments: The management metho managed in this way must be appropriate	d only has a direct impact on the plot concerned. For a corresponding impact in a biotope network, areas y distributed in line with an overall concept.
Stakeholders/sectors concerned	✓ Protected areas	✓ Tourism
	Hunting	Local community
	✓ Nature conservation	Spatial planning Transport
	Other:	
Legal situation	Voluntary participation by farmers in the measure.	
Economic/financial aspects	Costs of implementing the measure (€): Sources of financing:	In the Regional Natural Park (PNR) of the Massif des Bauges in France, for example, the contract is remunerated with € 89tha in all participating areas.
	Sources or imanority.	Private sector: sponsor(s) Private sector: other
		✓ Public: European     ✓ Public: national     ☐ Public: other       ✓ Public: regional     ☐ Public: local
	Socio-economic impacts	If fourism professionals are involved, this measure can add value to tourism (local produ- flowering landscape, events such as meadow management competitions)
Evaluation	The Specie-Rich Greedend Programme has been under very in Buder-Withbrishing Germany since 2002 and hea proved very successful. It more than 10,000 femines have participated in the actions, which is funded by the MEXA II and III programmes. In France, a total of eight nation paids are experimenting with string programmes. Experience in the Regional Natural Plack (Wild) of the Mexal does Budges has been very pool	
	both from the farmers' and the Park's pera Information sources:	cective.  Openman R., Gujer H.U. (ed.) (2003): Artenreiches Grünland bewerten und fürdem - MEKA und ÖQ der Procis. Utrect. 199 p.
Information &	I	der Prices, Grierr, 1960 p.

Parc naturel régional du Massif des Bauges; contact. Philippe Mestelan

65

Ecological Networks in the European Alps > E|F|D|I Accueil , Information services , Catalogue de mesures , measure\_search AAA Q Recherche Measure search This detailed search function allows you to identify those measures that are best suited to your conditions. Different elements can be combined as required. In many boxes multiple search terms can be selected by keeping Crtl (or apple on Mac) pressed. A search term can be removed from the selection while pressing Crtl. The results of the search are shown on the next page. Title or description of measure Affected habitats Involved sectors Agriculture Shrubs and wooded areas Water management Bogs and fens, wetlands Fishery Alpine habitats Hunting Grassland Impact Impact in particular on Ecological impact Time of realisation for measure Scope of impact Small mammals A Reduction of fragmentation or creation of new valuable habitats Immediate -Very localised (plot) \* Local (municipality) Big mammals Improvement or preservation of habitats Weeks Months Reptiles Element of ecological network Regional Amphibians Other Years Transregional Birds Long term National Implementation Implementation period Frequency Days Non-recurring Weeks Recurring Months Years Long term 👻 Economic and legal aspects Costs Socio-economic impacts Sources of financing all Private sponsor





#### **ECONNECT**



#### Improving ecological connectivity in the Alps

3 years (start Sept 08)

3,2 mio euro (76% Alpine Space EU)

16 partners (+4 observers) from all Alpine countries

Lead: Vienna University wildlife ecology (Prof. C. Walzer)









































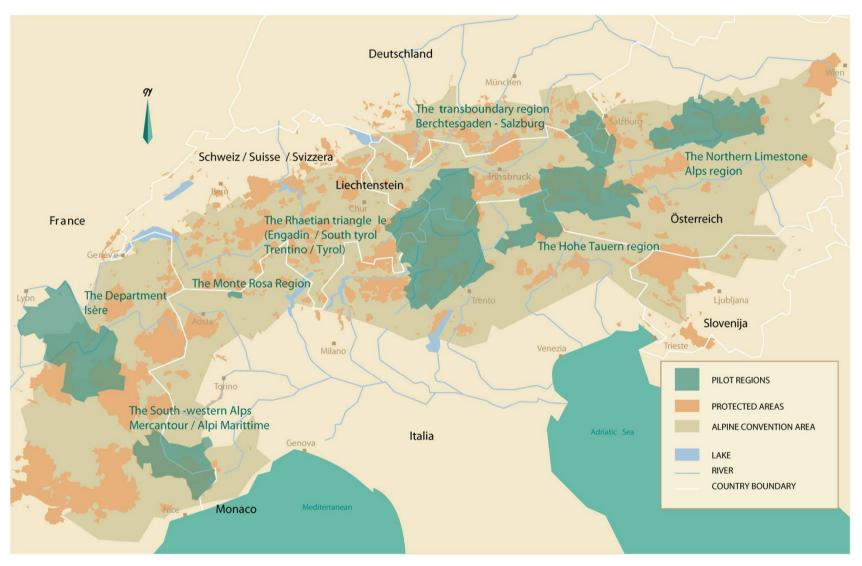








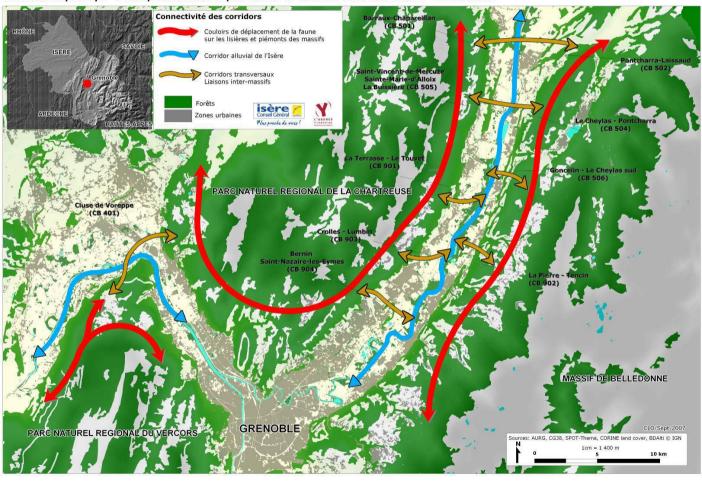






## Département Isère

Schéma de principe - Principaux flux de déplacement de la faune terrestre dans le Grésivaudan





## ... a dens peri-urban environment













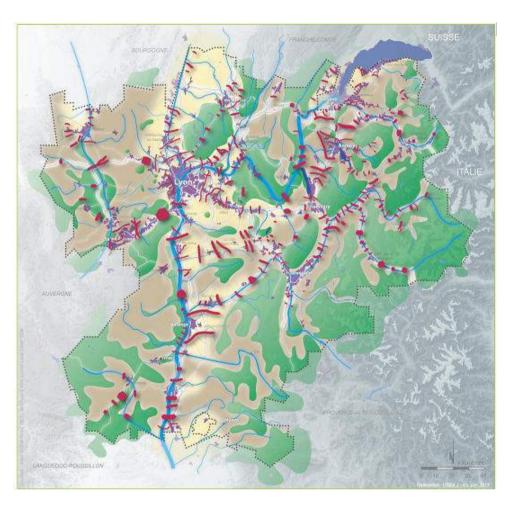
## ... with some specific problems







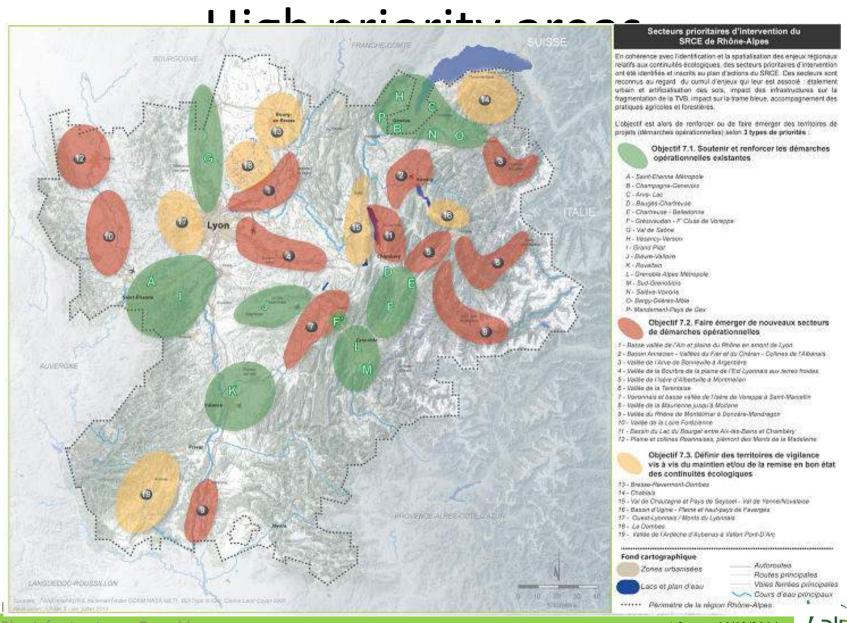





## The Regional Ecological

## Consistency Scheme SRCE







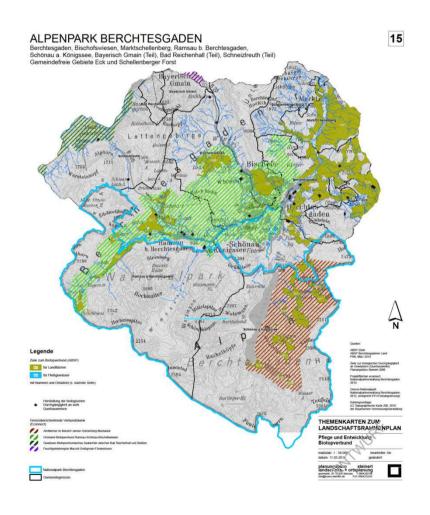


## Berchtesgaden Salzburg: connecting extensive greenland






## Landscape planning tools












## Northern Limestone Alps

Woodlands







## Small local pieces of a large puzzle

- Mercantour/Alpi Marittime
- Rhaetian Triangle
- Prealpi Giulie/Triglav

Measures in a variety of different natural and geographic contexts, involving different sectors and stakeholders



#### Facts sheets



Specific arguments for different stakeholder groups with concrete proposals for actions:

- Nature protection
- Agriculture
- Tourism
- Hunting, Silviculture,...

Film



The Wall





### One alpine Vision

- A coherent global approach
- Putting biodiversity conservation in a larger territorial context including the human needs

